# Palmer Point Park: A Wetland Restoration...

Ву

Jimmy Sellers, Coastal Management Specialist

Wetland Assessment, Regulation & Mitigation Session

INTECOL 9 - Orlando, FL

June 7, 2012





#### Co-Authors

- > Curtis Smith, P.G.
  - Sarasota County Project Manager

- > Jenna Vogt-Phillips, M.S.
  - Coastal Tech Project Engineer



#### Outline

- Location
- II. History
- III. USACE Role
- IV. Project Funding
- v. Pre-Project Site Conditions
- VI. Design & Permitting
  - Conceptual Designs
  - Construction Access
  - Minimization Measures
- VII. Construction

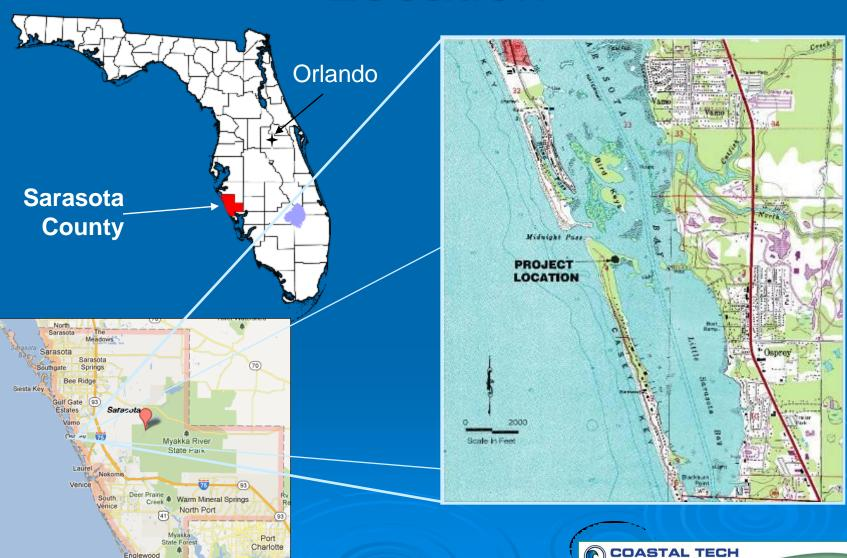


Charlotte

Manasota

Map Data ©2012 Google

#### Location



**Enhancing Coastal Life.** 

### History

- > ICWW Construction
  - 1960-1967
  - 152 miles long X 100 feet wide X 9 feet deep
  - Hydraulic dredging Spoil Disposal
  - Pinellas County south to Lee County
- Midnight Pass
  - Started a northern migration in 1969
  - Closed in 1983 by human intervention



## History



#### **USACE** Role

- Sarasota Bay designated a priority water body by US EPA
  - 40% of historical intertidal wetlands lost
  - Portion of the loss due to ICWW

- > 1135 Report for Sarasota Bay
  - "...improving the quality of the environment in the public interest."
  - Targeted 6 "islands" resulting from ICWW construction



#### **USACE** Role


- Ecosystem Restoration Report
  - Goal ...to ecologically restore the degraded habitat by removing exotic vegetation, excavating tidal channels, and planting native vegetation.
  - Objective ...restore the degraded ecosystem structure, function, and dynamic processes...and recommend the most efficient, reliable, and cost effective alternatives for restoring...

Enhancing Coastal Life.

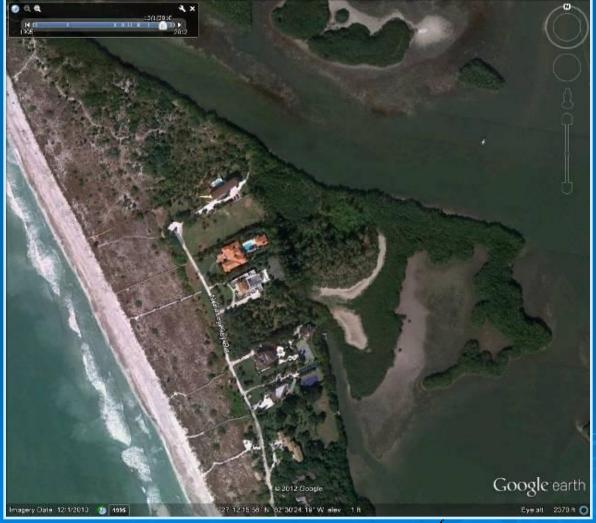
### **Project Funding**

- 1135 Funding for Construction did not get appropriated
- Sarasota County & the Sarasota Bay National Estuary Program partnered for 2 of the islands with funding from:
  - Southwest Florida Water Management District
    - Surface Water Improvement and Management (SWIM)
       Program
  - West Coast Inland Navigation District
  - Jacksonville Community Foundation



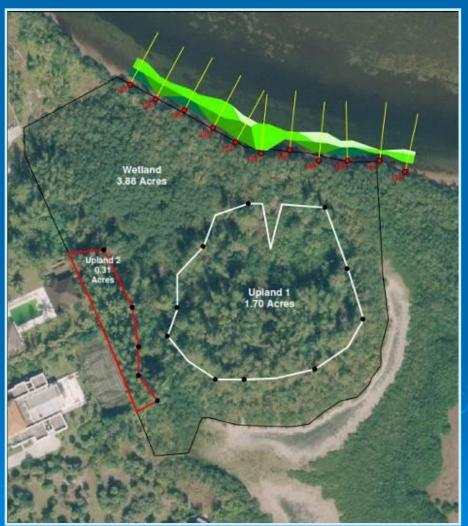
















**Brazilian Pepper Understory** 

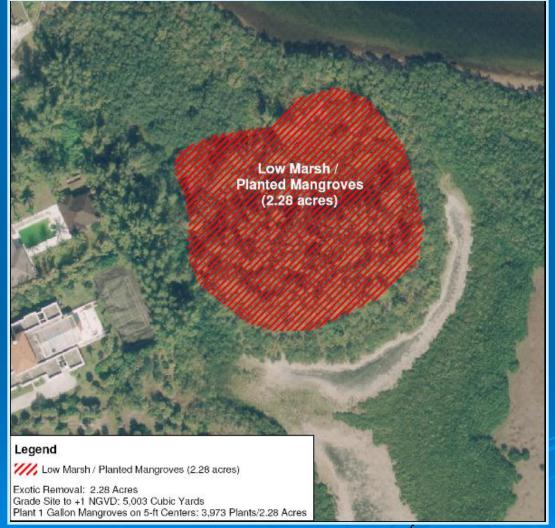
**Australian Pine Canopy** 

#### Conceptual Designs

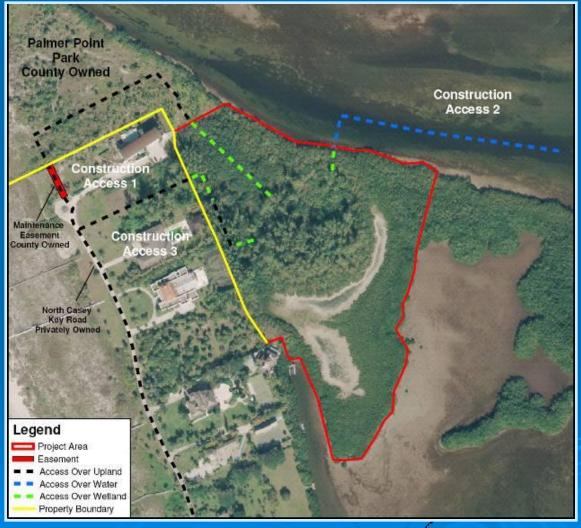
- Three Concepts
  - Concept 1 Grade down, Plant Mangroves
  - <u>Concept 2</u> Grade down, Excavate lagoon, Plant Mangroves
  - Concept 3 Grade down, Excavate lagoon, Install culvert, Plant Mangroves
- Concepts consistent with original 1135 Report Goals:
  - Exotic Removal
  - Tidal Channel Excavation
  - Planting Native Vegetation



Conceptual Design 1



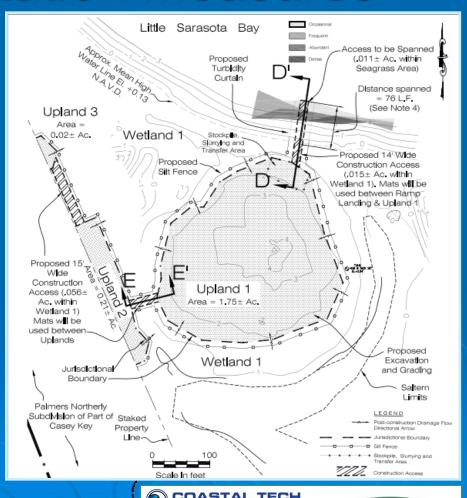
#### Construction Access





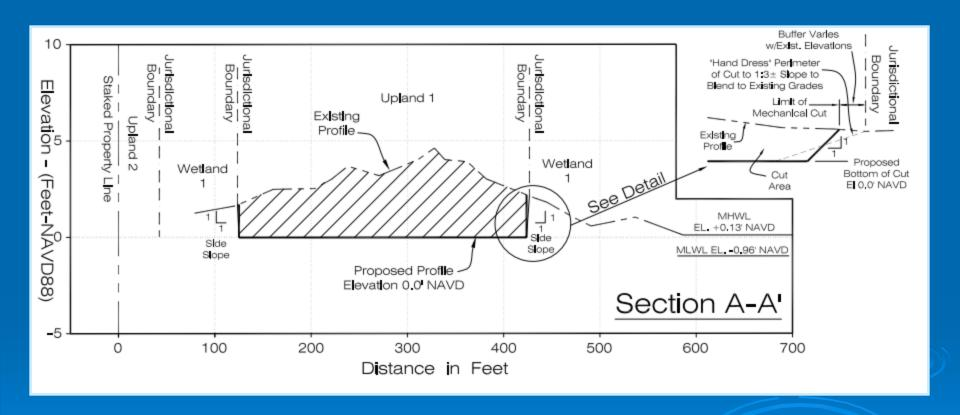
## Permitting: Wetland Minimization Measures





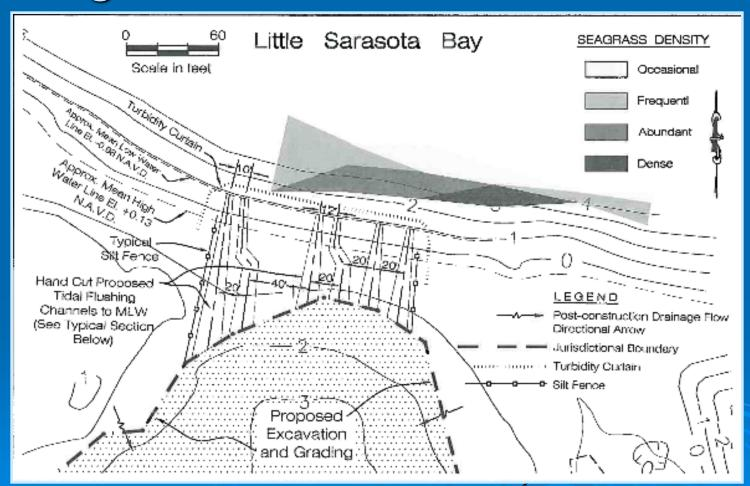
Enhancing Coastal Life.

## Permitting: Wetland Minimization Measures

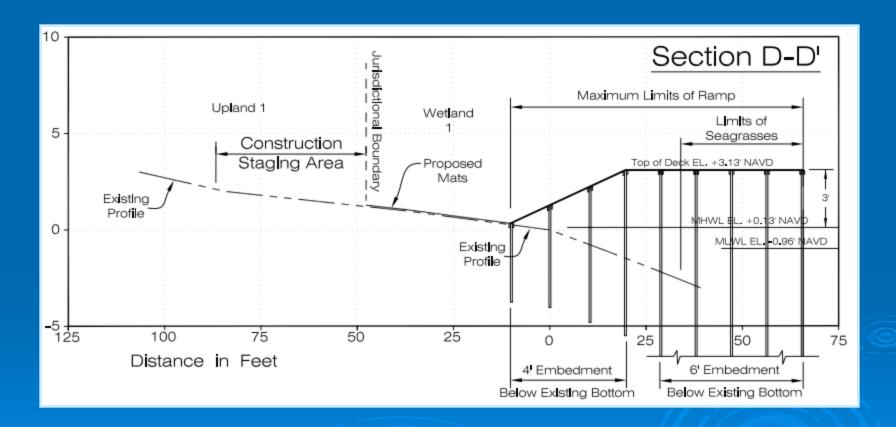




## Permitting: Mangrove Minimization Measures



## Permitted Project Seagrass Minimization Measures





#### Mid-Construction





#### Mid-Construction



### Mid-Construction







# Thank You! Questions?







